# World Health Organization **Tajikistan: Flood Hazard Distribution Map** GIONAL OFFICE FOR EUROPE Konibodom Konibodom Tursunzoda

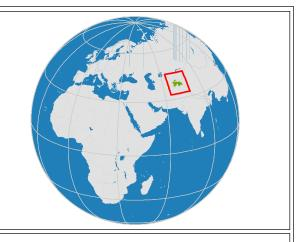
\_ Km

340

Projection: Geographic

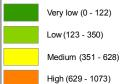
Geographic coordinate system: WGS 84

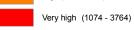
170

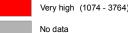


### Legend

# Flood hazard (index) (World Health Organization, 2010)







### International boundaries

(United Nations, 2010)

## **Major cities**

(Geonames, 2010)

The boundaries and names shown and the designations used on this map do not imply the expression of any opinion whatsoever on the part of the World Health Organization concerning the legal status of any country, territory, city or area or of its authorities, or concerning the delimitation of its frontiers or boundaries. Dotted lines on maps represent approximate border lines for which there may not yet be full agreement.

All reasonable precautions have been taken by WHO to produce this map. However this map is being distributed without warranty of any kind, either express or implied regarding its content. The responsibility for its interpretation and use lies with the user. In no event shall the World Health Organization be liable for damages arising from its use.

© WHO 2010. All rights reserved.

### **Further information**

Country Emergency Preparedness Programme in the European Region: alert@euro.who.int

e-atlas: vram@who.int